NEW

RIEGL BDF-1

- Laser rangefinder for bathymetric applications
- Surveying system with integrated IMU, GNSS, and data storage unit
- Optimized for UAV-borne operation
- Ideally suited for generating profiles of inland waterbodies
- Optionally equipped with up to two external cameras
- Active pitch compensation
- Essential performance improvement at adverse conditions by predetection averaging
- Highly accurate, reliable and informative bathymetric data resulting from RIEGL's proprietary hydrographic waveform processing

World Premiere at INTERGEO 2016

The *RIEGL* BDF-1 is a laser range finder specifically designed for bathymetric surveying tasks. The compact and lightweight device is ideally suited for generating profiles of inland waterbodies when operated from a UAV. The topo-bathymetric depth finder comprises a tilt compensation, an IMU/GNSS unit with antenna, a control unit, and can be equipped with up to two external digital cameras.

The BDF-1 laser depth finder sends out laser pulses at a rate of 4 kHz. The echo signal for each laser pulse is digitized and recorded for the entire range gate of 50 m. This means that predetection averaging of the waveforms can be performed in post processing, increasing the depth performance. The averaging rate can be chosen after the flight on basis of measurement conditions. Subsequently the waveforms are processed by *RIEGL's* new and patented hydrographic full waveform processing algorithm based on exponential decomposition. Finally data sets with high accuracy, high range resolution, and hydrography-specific attributes are provided which support point classification.

The BDF-1 is designed to be operated from low altitudes at moderate flying speeds, as in surveying missions carried out by UAV or RPAS. With a measurement rate of 4 kHz the distance of the measurements on the ground is in the range between 1 cm and 10 cm, depending on the flying speed and averaging rate.

An innovative optical design allows the device to be classified as Class 2 Laser product which can be considered safe for short beam exposure.

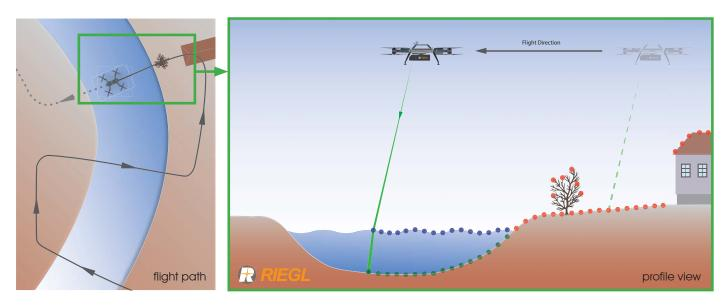
Typical applications include

- Generation of River Profiles
- Repeated Survey of Water Reservoirs
- Canal Surveying
- Landscaping
- Surveys for Planning and Hydraulic Engineering Work

visit our website www.riegl.com



RIEGL BDF-1 Measuring Principle



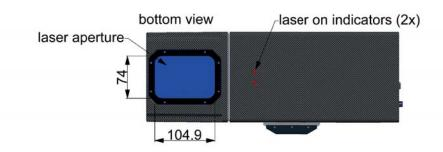
The figures above illustrate the measurement principle of the BDF-1 when operated from a UAV: The UAV performs a meander-like flight path over an inland water body (river, channel, or lake) while the BDF-1 is measuring downward with its defined and stabilized look-ahead angle. Profiles of the water surface (blue circles), ground (green circles) as well as the surrounding landscape (red circles) are generated this way. The multi-target capability of the rangefinder is not only employed for separating the water surface from the ground but also for vegetation penetration.

RIEGL BDF-1 Scan Data

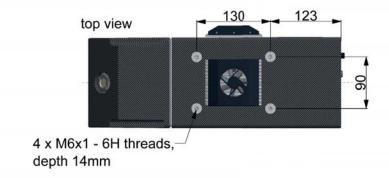


Riverine zone surveying is a typical application of the RIEGL BDF-1:

The image above shows a colorized 3D point cloud acquired with a VUX-1UAV combined with profiles acquired by the BDF-1. Both devices were mounted on the RiCOPTER. The combined dataset provides comprehensive information about the topography of the river and its surroundings. The locations of the detailed river profiles are selected according to hydrographic viewpoints. They can be used to assess water transportation, roughness, and clarity.







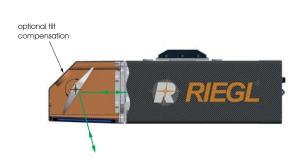
all dimensions in mm

Configurations RIEGL BDF-1

vertical setup for static measurements



horizontal setup with beam folding mirror including tilt compensation for UAV-borne surveying



Technical Data RIEGL BDF-1

Laser Product Classification

Class 2 Laser Product according to IEC60825-1:2014 (Ed. 03)

The following clause applies for instruments delivered into the United States: Complies with 21 CFR 1040.10 and 1040.11 except for deviations pursuant to Laser Notice No. 50, dated June 24, 2007.



Range Measurement Performance

Measuring Principle

time of flight measurement, echo signal digitization, online waveform processing, concurrent full waveform output for all measurements

Minimum Range Maximum Range Accuracy 1) 3) Precision 2) 3) Laser Pulse Repetition Rate

50 m 10 mm 5 mm 4 kHz

Achievable Secchi Depth vs. Measurement Rate⁴⁾

1.0 @ 4,000 meas./sec (single pulse) 1.2 @ 400 meas./sec (10 pulses averaged) 1.5 @ 40 meas./sec. (100 pulses averaged)

for each echo signal, high-resolution 16 bit intensity information is provided

532 nm (green) approx. 70 mm @ 1 m approx. 20 mm @ 20 m

Echo Signal Intensity Laser Wavelength Laser Beam Footprint

- 1) Accuracy is the degree of conformity of a measured quantity to
- 1) Accuracy is ine degree or committy of the state of th
- 4) Flight altitude 15 m above water surface.

Optional Tilt Compensation Performance⁵⁾

Single Axis Tilt Compensation Mechanism Compensation Range

Angle Measurement Resolution

Internal Sync Timer

swinging mirror up to 24° 0.0055°

LAN 10/100/1000 Mbit/sec

LAN 10/100/1000 Mbit/sec

SDXC (SD 3.0) Slot (up to 2TB)

for real-time synchronized time stamping of scan data

5) Tilt compensation is only available with Embedded GNSS-Inertial System

Data Interfaces

Configuration Scan Data Output **GNSS** Interface

External Memory Interface External Camera External GNSS Antenna

General Technical Data

Power Supply Input Voltage / Consumption Main Dimensions (L x W x H) Weight Humidity **Protection Class**

Max. Flight Altitude (operating / not operating) Temperature Range

Optional Components (integrated)

Embedded GNSS-Inertial System

Optional Components (external)

Digital Camera

TTL input/output for up to two digital cameras SMA connector 11 - 33.6 V DC / typ. 50 W

143 x 180 x 450 mm approx. 5.3 kg max. 80 % non condensing @ 31°C IP64, dust and splash-proof

TTL input for 1PPS synchronization pulse

16 500 ft (5 000 m) above MSL / 18 000 ft (5 500 m) above MSL 0°C up to +40°C (operation) / -20°C up to +50°C (storage)

Serial RS232 interface for data string with GNSS-time information,

Applanix APX-15 UAV high performance multi-channel, multi-band GNSS receiver, solid-state MEMS IMU

RGB digital camera, 24.3 MPixel, APS-C, 24 mm focal length, FOV 83°



RIEGL Laser Measurement Systems GmbH

Riedenburgstraße 48 3580 Horn, Austria Phone: +43 2982 4211 | Fax: +43 2982 4210 office@riegl.co.at www.riegl.com

RIEGL USA Inc.

Orlando, Florida | info@rieglusa.com | www.rieglusa.com

RIEGL Japan Ltd.

Tokyo, Japan | info@riegl-japan.co.jp | www.riegl-japan.co.jp

RIFGL China Ltd.

Beijing, China | info@riegl.cn | www.riegl.cn

